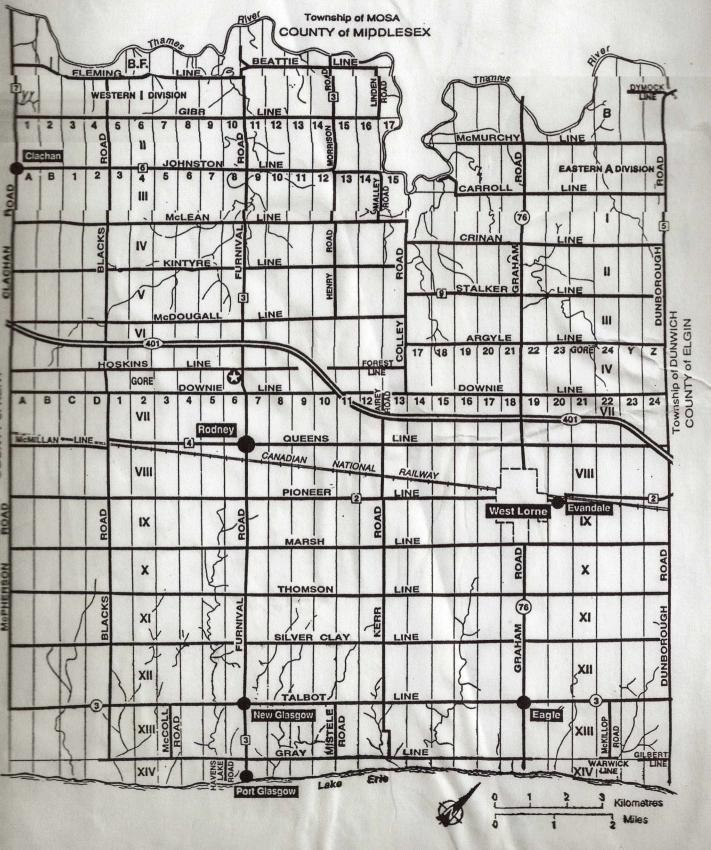
CLACHAN COMMUNITY TWEEDSMUIR HISTORY



Township of ALDBOROUGH





DAKOTA LEGACY ALDBOROUGH TOWNSHIP

This polygonal, or many-sided, barn is a rarity in Southwestern Ontario. I have often wondered why this uniquely designed barn was built in Aldborough Township.

When I was painting the original, I researched the barn's history and found a possible explanation for Herbert and Charlotte Baker to have chosen to build a polygonal barn here in the late 1890's.

The Bakers bought the Aldborough farm in the 1880's. They had a young daughter and their son Frank was born in 1890. When Frank was a baby the family moved west to the Dakotas. They did not enjoy the Dakota climate and soon returned to their Aldborough farm. Shortly after their return they chose to build an octogonal barn for their Holstein dairy herd. I believe their decision to build an octogonal barn was influenced by barns that were being built in the Dakotas at that time.

Polygonal barns were becoming popular in certain areas of North America in the mid to late 1800's. By 1880 farm publications were encouraging dairy farmers to build round or polygonal barns. Many farmers in Western United States and Canada took this advice. Round and polygonal barns built during this time still remain in Kansas, Nebraska, and the Dakotas.

The polygonal barn provided shelter for the animals, their food, and equipment until the Bakers needed more space. In 1905 they added the rectangular portion to the barn. The Bakers farmed this land until it was sold to the Savik family in 1958. This family still lives there and in 1989 they removed the rectangular section and planned to restore the polygonal barn.

These unique barns were well designed. The lower level has animal stalls built in a radial design. They feed in the centre of the barn. Hay is pitched down from the loft to this central location. There are no support beams to clutter either level and most of the space inside the barn is useable. This unique design has made the barn a landmark in an area where agricultural buildings are commonplace.

The original painting is one of four oil paintings commissioned by Aldborough Township Council to celebrate their local heritage. The original measures 18" by 24" and hangs in the Aldborough Township Office near Rodney, Ontario.

Marie Spence



Present owner: John & Evelyn Gardiner Location: South half of Lot 7, Concession 3 Date:July,2009 Type of farming:Cash crop & livestock Owners:

1800s-John Scott purchased the land from the Crown -land passed on to son John Scott 1900s- John Gardiner & Evelyn Gardiner purchased the land here in West Elgin County



Present owner: Willa Johnston (h. Nelson Johnston deceased July 20,2008)

Location: South half of Lot 5, Concession 3 &S.E. 1/4 of Lot 4

Date:June 2009

Type of farming: Mixed-livestock, corn, beans wheat, hay etc.

Owners:

In 1830, the crown sold the land to James Strachan

In 1848 Strachan sold it to the Trustees of the University of Kingston

In 1856 Queen's College sold it to Donald Mc Lean

In 1863 Donald Mc Lean sold it to Dugald Mc Lean

In 1883 Andrew Allan bought the land for \$6000.00

the In 1913 John Allan bought the land. He also owned the other 50 acres now with farm(S.E.1/4 of Lot4) since 1910.

In 1924, the owner was Bill Scott

In 1950, Nelson& Willa Johnston bought the farm.


This farm is in (West) Elgin County





Present owner:Richard & Rodger Hadash Location:North half of Lot 11,Concession 4 Date June,2009 Type of farming:Cash crop & livestock Owners:

-1927, Albert H.. & Hannah M. Howe 1927-1929, Fred C. Eberhardt 1929-1932, Benjamin B. Graham 1932-1990, Frank & Greta Quinton 1990-2004, George & Janet Quinton 2004-----Richard & Rodger Hadash West Elgin County





Present owner: Allan & Lois Wollner Location:South half of Lot ,Concession 2 July,2009

Type of farming: Cash crop& livestock cattle,pigs,chickens

Owners:

1867-Henry Ross Archer purchased this land from the Crown Owned for a short period by Duncan McColl and then Railton Smith 1877-Jacob Woolner bought the property 1890-Martin Woolner took over 1942-Gordon Woolner became owner 1980-Allan& Lois Woolner became the owners









Present owner: Lyle & Norma Mann

Location: Lot 3, Concession 1

Date: July 2009

Type of farming: Cash crop & livestock

Owners:

1894- Henry & Agnes Mann purchased the land from Al Campbell. They raised 10 boys & 1 girl here.

1921- Firmin & Rebecca (Willich)Mann took over.They had 2 children Ruth & Lyle

1995- Alan Mc Intyre bought the farm









Present owners: Kevin & Marguerite Alderton

Location: Concession 1, Lot 6

Date: July 2009

Type of farming: Cash crop &livestock

Owners:

1793- James Fleming-likely Elgins's 1 st. European settler on the south bank of the Thames River.

---- Taylor sisters

---- Roy & Betty Alderton

----Kevin & Marguerite Alderton





Spence Farm




Graham Farm Location:South half of Lot 3,Concession 4





Corson Hornal Farm



Alex James Farm



Carson Graham Farm

Barn

Photo

Info

- 1. How many barns on property?
- 2. 911 address with name, conc, county
- 3. Original owner of land and all owners up until now.
- 4. Present barn age year built
- 5. Each barn and its size and description e.g. wood, colour
- 6. Type of farming livestock, hay, etc
- 7. Have there ever been any problems e.g fire and this barn has been rebuilt